Summary & comments Miss J Townsend

- 1.1. Miss J Townsend [35], who is the daughter to Mr A Townsend (19), reports using the Routes from Whitelye to Barbadoes and Tintern for pleasure, walking, playing with friends in the woods and walking dogs from 1983 to 2013. Although there is no specific end date recorded on the evidence form, it does represent 30 years from 1983 to 2013, of which 14 years are relevant for the 1977 to 1997 period.
 - (i) During this period she has lived at her family home in the area and has walked, cycled and horse ridden the Route weekly during school holidays believing them to be public byways open to all traffic and that she had a right to do so; "as there were no signs to indicate you couldn't. Plus lots of other people used it".
 - (ii) She continues to describe the Routes as a clearly defined track that has always run over the same alignment and apart from using it she wandered about freely. She recalls that there have never been gates, locked gates or stiles across it. She does not remember any fingerpost signs or any other notices or signs on or near the way.
 - (iii) She reports that she saw friends, relatives, local residents and horse riders using the Routes and adds that her family and friends have enjoyed walking here for years and would like to carry on as it is something that she has done since childhood.

Comments

- (iv) Miss J Townsend states that she has walked, cycled and horse ridden the Routes believing them to be public byways open to all traffic.
- (v) Therefore, as her evidence is based on her walking, cycling, horse-riding activities and her observation of other walkers and horse riders, this submission supports public bridleway rights.

2 4 AUG 2017



PUBLIC RIGHTS OF WAY EVIDENCE FORM

The following questions should be answered as fully as possible and the form returned to Countryside Access, Public Rights of Way, Definitive Map Officer, Monmouthshire County Council, County Hall, Usk, together with a plan showing the alleged public path clearly marked.

IMPORTANT

If your use of the way is especially relevant to the claim an Officer from Monmouthshire County Council will contact you in order to take a more detailed statement from you.

WARNING

Please take the time to answer the questions carefully and in full. If it becomes apparent that

a witness has kept back any information, the value of that witness's evidence may be questioned. This may cause the witness's case to fail. Incomplete evidence can result in the holding of unnecessary public inquiries and the waste of your public money.
SECTION A: GENERAL
1. Full Name:
Address:
Tel No:
Date of Birth:
SECTION B: DETAILS OF THE ROUTE
2 DESCRIBE ROUTE OF WAY:
From Whitelye
To Barbados - Lintern
To Star bodies Street
I believe status of route is (* please delete where appropriate)*Feetpath/*Bridleway/*Byway open to all traffic/*Restricted Byway As shown on the attached plan marked in red between the Points
PLEASE BE AS PRECISE AS POSSIBLE

Have you used the above way? YES CHO If you have used only part of the way, would you mark the part which you used on the

(a) For what purpose? (e.g. pleasure, to school/work)

01-13 JCT 10F6



(b) Where you were going (to and from)?

home to tintern etc

(c) During which years did you use the way?

1983 until present

(d) How many times a year? Please be as precise as you can. Was it seasonal? (If different use at different periods, please give approximate dates of various use.)

Weekly, school holidays

(e) By what means (i.e. foot, horse, pedal cycle, cart, motor cycle, motor vehicle)

Foot bike horse riding.

(f) Is the way, or was it, a short cut for you? If so why?

no because just for pleasure.

(a) When using the path where did you live? If different places for different periods 4. please give dates - in years.

he same address in section

(b) If you rode a horse 4.

(i) where did you stable/keep it and ride it from? Please give dates in years.

Parents have 1985 unil present

(ii) At what time of the day was it your custom to ride? Please be as precise as possible.

All Limes after school of

If you were riding, did you ever use the way with the hunt

NO

(a) When using it, did you believe you had a right to do so?

(b) What made you think you had a right?
NO signs to indicate you calldn't.
) Ws Lots of other people used it.

Have you ever been given permission (whether or not you actually asked for it) to use the way? If so by whom and to do what?

NO

01-13 JCT 2 of 6



	su jynwy
8.	When you used it, was there always a clearly defined track or path which could be followed by a stranger?
	yes.
	J
9.	Has the way always run over the same route? YES / 🏂 If it has altered, give details and dates. Please mark any changes, which you
	experienced on the plan.
	Its only changedin2013.
10	Did you keep to the noth claimed any and of soluble to your deal of the latest and the soluble to the soluble t
10.	Did you keep to the path claimed or wander freely between start and finish?
	Wander freely.
11.	To your knowledge have there ever been any gates or stiles on the way? If so where were they and when did you see them? Please mark them on the plan
	N 0
12.	If gates, were any ever locked? If so, say where and when, and by whom? Please mark them on the plan.
	NO
13.	Do you remember any direction or finger posts on or near the way? If so, where and
10.	when and what did they say? Please mark them on the plan.
-	hour Leweper.
14.	Do you remember any other notices or signs on or near the way? If so what did they say? Where and when did you see them?
	Please mark the plan to show location of any signs.
	Dont remember
15	If you have ever been an owner or tenant of land crossed by the way or a worker for him or her, please give names and dates. If not, write "NO".
	NO
10	
16	If you were a tenant or employee, did you receive any instructions as to the use of the way by the public? If so, what were they?
	WO
17.	If you were an owner or tenant, did you recognise that the way was a public right of
	way?
	, , ,

01-13 JCT 30F6



18.	Was a close relative of yours (e.g. spouse or parent) working for a tenant or landowner fronting the way?
	NO
19.	Did you ever encounter any obstructions not already described (in 12 above)?
	NO.
20.	Have you ever been stopped or turned back or do you know if this has happened to anyone else?
If so,	please say, how, where and when this was, and by whom. \bigcirc
21.	Have you seen other people using the way in the same manner as yourself? Where they your companions? If so, how many were there and when was it? Please give what details you can. YES HENDS PELOTIVE* 1000 TESILENT. WHOTSE TIDES.
22.	If you were riding or walking have you ever seen anyone driving motor or horse drawn vehicles? If so, what did you see and how often?
23.	If you ever did so, when did you last drive, or were a passenger in, a vehicle that went through the way? What type of vehicle was it?
	WO
24.	Did you recognise any people using the way as being owners or tenants of land next to the way? If so, who? $ {\textstyle {\cal N}{\cal O}} $
25.	If you have ceased using the way, please say why.
	yes due to obstruction on
	entrance in 2013
	01-13 JCT 4 of 6

01_13MOD_PB: User Evidence Form - JCT (35) (pg 4 of 6)
Appendix 6.28.4



26.	separate sheet.
e.	my family, Friends and I
	my family, Friends and I have enjoyed walking there for year's. I would like to be able to carry on has
	tor years. I would like
5	to he able to carry on has
	Les something I have do since a young child.
	a young child.

- 27. Did someone write down your answers on this form for you? If so, please give his/her name and address.
- 28. IMPORTANT! Strike out words to answer this.

<u>I am/ am not</u> willing to attend a hearing or public inquiry to stand by what I have written and to answer questions there if this should be necessary

SECTION C: IMPORTANT DECLARATION

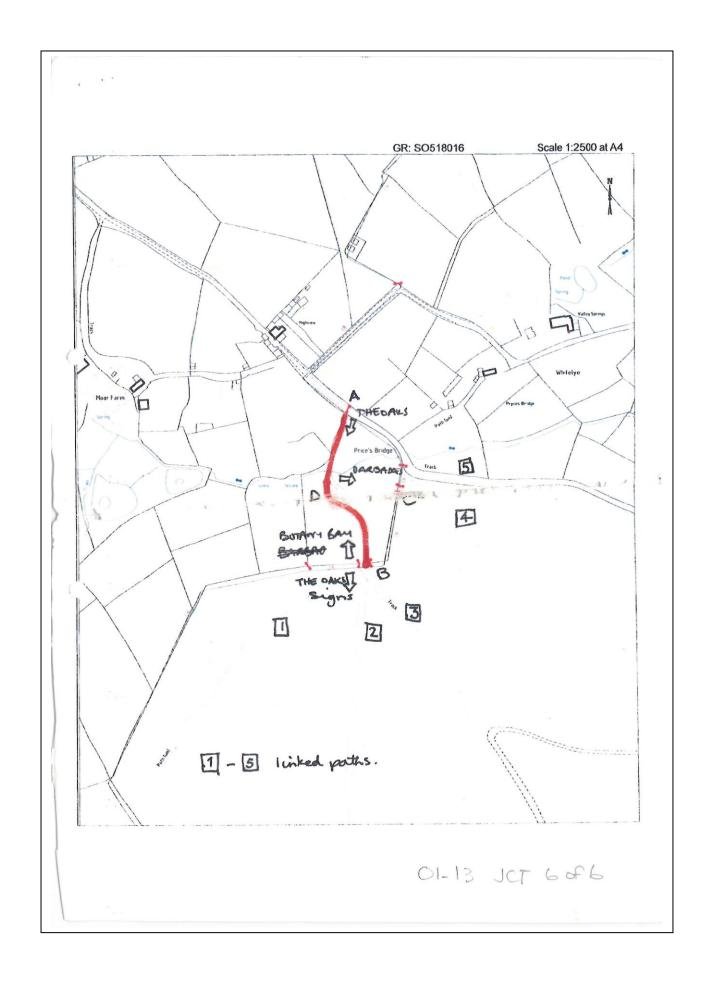
Please note: As this form is supporting evidence to a modification application it will become a public document when submitted to the Council and will be open to the public, including the owners of the way.

I hereby certify that to the best of my knowledge and belief the facts that I have stated are true.

Signed:

Date: 2.8.17

CI-13 JCT 50F6



01_13MOD_PB: User Evidence Form - JCT (35) (pg 6 of 6) Appendix 6.28.6

Summary & comments Mrs G Phillips

- 1.1. Mrs G Phillips [36], who is related to Mr J Phillips (25), reports walking for pleasure along the Route from Prices Bridge (off Botany Bay to Whitelye Road) to Whitelye from 1952 to 2016. Although this covers 64 years, only 20 years are relevant for the 1977 to 1997 period.
 - (i) During this period she has lived in the area and believed that the Routes were public footpaths and that she has always had a right to use them as a short cut to Wimberry Woods. She further reports that she walked the Routes 8 to 10 times a year mostly in June, July and August and has always known them to be public footpaths.
 - (ii) She continues to describe the Routes as defined tracks that have always run over the same alignment and that she has kept to them that have to her knowledge never had gates, locked gates or stiles across it.
 - (iii) She does not recall directional fingerpost, any other notices or signs on or near the way.
 - (iv) She reports seeing other people "at least 3 sometimes more during 1952 -2016".

Comments

- (v) Mrs G Phillips states that she has walked the Route believing the status of the Route to be a footpath.
- (vi) Therefore, as her evidence is based on walking and her observation of other walkers this submission supports public footpath rights.

2 4 AUG 2017



PUBLIC RIGHTS OF WAY EVIDENCE FORM

The following questions should be answered as fully as possible and the form returned to Countryside Access, Public Rights of Way, Definitive Map Officer, Monmouthshire County Council, County Hall, Usk, together with a plan showing the alleged public path clearly marked.

IMPORTANT

If your use of the way is especially relevant to the claim an Officer from Monmouthshire County Council will contact you in order to take a more detailed statement from you.

WARNING

Please take the time to answer the questions carefully and in full. If it becomes apparent that a witness has kept back any information, the value of that witness's evidence may be questioned. This may cause the witness's case to fail. Incomplete evidence can result in the holding of unnecessary public inquiries and the waste of your public money.

holding of unnecessary public inquiries and the waste of your public money.			
SECT	SECTION A: GENERAL		
1.	Full Name:		
	Address:		
	Tal Na		
	Tel No:		
[Date of Birth		
SECT	TION B: DETAILS OF THE ROUTE		
	SCRIBE ROUTE OF WAY:		
From	PRICES BRIDGE (SHE BOTTNY BAY TO WHITCHY RE	110)	
То	WHITCHE		
all traff	re status of route is (* please delete where appropriate)*Footpath/ *Bridleway/ iic/ *Restricted Byway own on the attached plan marked in red between the Points	* Byway open t o	
	PLEASE BE AS PRECISE AS POSSIBLE		
	Have you used the above way? If you have used only part of the way, would you mark the part which y plan. (a) For what purpose? (e.g. pleasure, to school/work)	ou used on the	
	PLEASULE		

01-13 GP 166



	(b) Where you were going (to and from)?
	Tinter to withery woods
	(c) During which years did you use the way?
	1962 10 2016
	(d) How many times a year? Please be as precise as you can. Was it seasonal? (If different use at different periods, please give approximate dates of various use.)
	8 - 10 TIMES PER YEAR
	MOSTRY JUNG JUNY OF AUGUST
	(e) By what means (i.e. foot, horse, pedal cycle, cart, motor cycle, motor vehicle)
	(f) Is the way, or was it, a short cut for you? If so why?
	SHORT CUT TO WIMBERRY WOODS
4.	(a) When using the path where did you live? If different places for different periods please give dates – in years. ปราเวา 1952 10 1968
	CATBROOOK 1968 - 2016
4.	(b) If you rode a horse (i) where did you stable/keep it and ride it from? Please give dates in years.
	(ii) At what time of the day was it your custom to ride? Please be as precise as possible.
5.	If you were riding, did you ever use the way with the hunt?
6.	(a) When using it, did you believe you had a right to do so? ਪ ਨ੍ਵ
	(b) What made you think you had a right?
	Aways known as luster forthank
7.	Have you ever been given permission (whether or not you actually asked for it) to use the way? If so by whom and to do what?
	No (DID NOT NEED PENYISSION)

01-13 GP 20F6



8. When you used it, was there always a clearly defined track or path which could be followed by a stranger? 9. Has the way always run over the same route? YES / No If it has altered, give details and dates. Please mark any changes, which you experienced on the plan. 10. Did you keep to the path claimed or wander freely between start and finish? 11. To your knowledge have there ever been any gates or stiles on the way? If so where were they and when did you see them? Please mark them on the plan 12. If gates, were any ever locked? If so, say where and when, and by whom? Please mark them on the plan. 13. Do you remember any direction or finger posts on or near the way? If so, where and when and what did they say? Please mark them on the plan. 14. Do you remember any other notices or signs on or near the way? If so what did they say? Where and when did you see them? Please mark the plan to show location of any signs. 15. If you have ever been an owner or tenant of land crossed by the way or a worker for him or her, please give names and dates. If not, write "NO". 16. If you were a tenant or employee, did you receive any instructions as to the use of the way by the public? If so, what were they? 17. If you were an owner or tenant, did you recognise that the way was a public right of way?		sir jynivy
9. Has the way always run over the same route? YES / NO If it has altered, give details and dates. Please mark any changes, which you experienced on the plan. 10. Did you keep to the path claimed or wander freely between start and finish? ***REAT TO PATH** 11. To your knowledge have there ever been any gates or stiles on the way? If so where were they and when did you see them? Please mark them on the plan 12. If gates, were any ever locked? If so, say where and when, and by whom? Please mark them on the plan. 13. Do you remember any direction or finger posts on or near the way? If so, where and when and what did they say? Please mark them on the plan. 14. Do you remember any other notices or signs on or near the way? If so what did they say? Where and when did you see them? Please mark the plan to show location of any signs. 15. If you have ever been an owner or tenant of land crossed by the way or a worker for him or her, please give names and dates. If not, write "NO". 16. If you were a tenant or employee, did you receive any instructions as to the use of the way by the public? If so, what were they?	8.	
If it has altered, give details and dates. Please mark any changes, which you experienced on the plan. 10. Did you keep to the path claimed or wander freely between start and finish? 11. To your knowledge have there ever been any gates or stiles on the way? If so where were they and when did you see them? Please mark them on the plan. 12. If gates, were any ever locked? If so, say where and when, and by whom? Please mark them on the plan. 13. Do you remember any direction or finger posts on or near the way? If so, where and when and what did they say? Please mark them on the plan. 14. Do you remember any other notices or signs on or near the way? If so what did they say? Where and when did you see them? Please mark the plan to show location of any signs. 15. If you have ever been an owner or tenant of land crossed by the way or a worker for him or her, please give names and dates. If not, write "NO". 16. If you were a tenant or employee, did you receive any instructions as to the use of the way by the public? If so, what were they?		4 es
10. Did you keep to the path claimed or wander freely between start and finish? ***REAT TO PARK** 11. To your knowledge have there ever been any gates or stiles on the way? If so where were they and when did you see them? **Please mark them on the plan** 12. If gates, were any ever locked? If so, say where and when, and by whom? **Please mark them on the plan** 13. Do you remember any direction or finger posts on or near the way? If so, where and when and what did they say? **Please mark them on the plan**. 14. Do you remember any other notices or signs on or near the way? If so what did they say? Where and when did you see them? **Please mark the plan to show location of any signs.* 15. If you have ever been an owner or tenant of land crossed by the way or a worker for him or her, please give names and dates. If not, write "NO". 16. If you were a tenant or employee, did you receive any instructions as to the use of the way by the public? If so, what were they?	9.	If it has altered, give details and dates. Please mark any changes, which you
11. To your knowledge have there ever been any gates or stiles on the way? If so where were they and when did you see them? Please mark them on the plan 12. If gates, were any ever locked? If so, say where and when, and by whom? Please mark them on the plan. 13. Do you remember any direction or finger posts on or near the way? If so, where and when and what did they say? Please mark them on the plan. 14. Do you remember any other notices or signs on or near the way? If so what did they say? Where and when did you see them? Please mark the plan to show location of any signs. 15 If you have ever been an owner or tenant of land crossed by the way or a worker for him or her, please give names and dates. If not, write "NO". 16 If you were a tenant or employee, did you receive any instructions as to the use of the way by the public? If so, what were they?		465
11. To your knowledge have there ever been any gates or stiles on the way? If so where were they and when did you see them? Please mark them on the plan 12. If gates, were any ever locked? If so, say where and when, and by whom? Please mark them on the plan. 13. Do you remember any direction or finger posts on or near the way? If so, where and when and what did they say? Please mark them on the plan. 14. Do you remember any other notices or signs on or near the way? If so what did they say? Where and when did you see them? Please mark the plan to show location of any signs. 15. If you have ever been an owner or tenant of land crossed by the way or a worker for him or her, please give names and dates. If not, write "NO". 16. If you were a tenant or employee, did you receive any instructions as to the use of the way by the public? If so, what were they?	10.	Did you keep to the path claimed or wander freely between start and finish?
were they and when did you see them? Please mark them on the plan 12. If gates, were any ever locked? If so, say where and when, and by whom? Please mark them on the plan. 13. Do you remember any direction or finger posts on or near the way? If so, where and when and what did they say? Please mark them on the plan. No 14. Do you remember any other notices or signs on or near the way? If so what did they say? Where and when did you see them? Please mark the plan to show location of any signs. 15 If you have ever been an owner or tenant of land crossed by the way or a worker for him or her, please give names and dates. If not, write "NO". No 16 If you were a tenant or employee, did you receive any instructions as to the use of the way by the public? If so, what were they?		Kell to Paris
12. If gates, were any ever locked? If so, say where and when, and by whom? Please mark them on the plan. 13. Do you remember any direction or finger posts on or near the way? If so, where and when and what did they say? Please mark them on the plan. 14. Do you remember any other notices or signs on or near the way? If so what did they say? Where and when did you see them? Please mark the plan to show location of any signs. 15 If you have ever been an owner or tenant of land crossed by the way or a worker for him or her, please give names and dates. If not, write "NO". 16 If you were a tenant or employee, did you receive any instructions as to the use of the way by the public? If so, what were they?	11.	
Please mark them on the plan. 13. Do you remember any direction or finger posts on or near the way? If so, where and when and what did they say? Please mark them on the plan. 14. Do you remember any other notices or signs on or near the way? If so what did they say? Where and when did you see them? Please mark the plan to show location of any signs. 15 If you have ever been an owner or tenant of land crossed by the way or a worker for him or her, please give names and dates. If not, write "NO". 16 If you were a tenant or employee, did you receive any instructions as to the use of the way by the public? If so, what were they? 17. If you were an owner or tenant, did you recognise that the way was a public right of		
when and what did they say? Please mark them on the plan. 14. Do you remember any other notices or signs on or near the way? If so what did they say? Where and when did you see them? Please mark the plan to show location of any signs. 15 If you have ever been an owner or tenant of land crossed by the way or a worker for him or her, please give names and dates. If not, write "NO". 16 If you were a tenant or employee, did you receive any instructions as to the use of the way by the public? If so, what were they? 17. If you were an owner or tenant, did you recognise that the way was a public right of	12.	
when and what did they say? Please mark them on the plan. 14. Do you remember any other notices or signs on or near the way? If so what did they say? Where and when did you see them? Please mark the plan to show location of any signs. 15 If you have ever been an owner or tenant of land crossed by the way or a worker for him or her, please give names and dates. If not, write "NO". 16 If you were a tenant or employee, did you receive any instructions as to the use of the way by the public? If so, what were they? 17. If you were an owner or tenant, did you recognise that the way was a public right of		
 Do you remember any other notices or signs on or near the way? If so what did they say? Where and when did you see them? Please mark the plan to show location of any signs. If you have ever been an owner or tenant of land crossed by the way or a worker for him or her, please give names and dates. If not, write "NO". If you were a tenant or employee, did you receive any instructions as to the use of the way by the public? If so, what were they? If you were an owner or tenant, did you recognise that the way was a public right of 	13.	when and what did they say? Please mark them on the plan.
 If you have ever been an owner or tenant of land crossed by the way or a worker for him or her, please give names and dates. If not, write "NO". If you were a tenant or employee, did you receive any instructions as to the use of the way by the public? If so, what were they? If you were an owner or tenant, did you recognise that the way was a public right of 	14.	say? Where and when did you see them?
him or her, please give names and dates. If not, write "NO". If you were a tenant or employee, did you receive any instructions as to the use of the way by the public? If so, what were they? If you were an owner or tenant, did you recognise that the way was a public right of		No
 If you were a tenant or employee, did you receive any instructions as to the use of the way by the public? If so, what were they? If you were an owner or tenant, did you recognise that the way was a public right of 	15	
way by the public? If so, what were they? 17. If you were an owner or tenant, did you recognise that the way was a public right of		
17. If you were an owner or tenant, did you recognise that the way was a public right of	16	
	17.	

01.13 GP 30f6



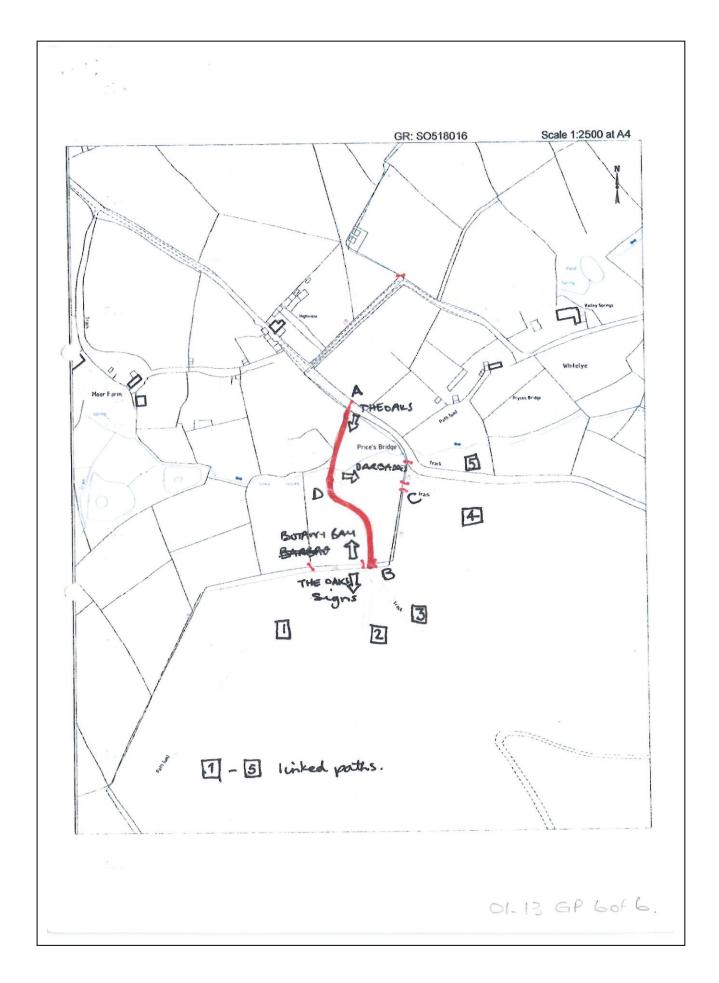
		sir fynwy
	18.	Was a close relative of yours (e.g. spouse or parent) working for a tenant or landowner fronting the way?
		No
	19.	Did you ever encounter any obstructions not already described (in 12 above)?
		No
	20.	Have you ever been stopped or turned back or do you know if this has happened to
		anyone else?
	If so,	please say, how, where and when this was, and by whom.
		No
ì		
	21.	Have you seen other people using the way in the same manner as yourself? Where
	21.	they your companions? If so, how many were there and when was it? Please give
		what details you can.
		AT LEAST 3 SOMETIMES MORE DURING 1952-2016
	22.	If you were riding or walking have you ever seen anyone driving motor or horse
	22.	drawn vehicles? If so, what did you see and how often?
		\mathcal{N}_{o}
١		/ ٧٥
	23.	If you ever did so, when did you last drive, or were a passenger in, a vehicle that went
		through the way? What type of vehicle was it?
	24.	Did you recognise any people using the way as being owners or tenants of land next
		to the way? If so, who?
		1/0
		. 00
	25.	If you have ceased using the way, please say why.
		S

01-13 GP 40F6



	COUNTY, COUNCIL SIF TYPINGY
26.	If you wish to give any further particulars, please do so here, or continue on a separate sheet.
07	
	Did someone write down your answers on this form for you? If so, please give his/her name and address.
28.	IMPORTANT! Strike out words to answer this.
<u>I am/ a</u> written	am not willing to attend a hearing or public inquiry to stand by what I have and to answer questions there if this should be necessary
SECT	ION C: IMPORTANT DECLARATION
become	note: As this form is supporting evidence to a modification application it will e a public document when submitted to the Council and will be open to the including the owners of the way.
	y certify that to the best of my knowledge and belief the facts that I have are true.
	Signed: Date: 07. 08. 2017

01-13 GP 5 of 6



01_13MOD_PB: User Evidence form GP (36) (pg 6 of 6) Appendix 6.29.6

Summary & comments Mrs S Bittle

- 1.1. Mrs S Bittle [37], reports walking dogs for pleasure, from the woods at Whitelye past High View House through to Barbadoes down to Botany Bay and then Tintern, from the 1980s onwards. Although there is no specific end date recorded on the evidence form, it does represent 33 years from 1980 to 2013, of which 17 years are relevant for the 1977 to 1997 period.
 - (i) During this period she visited her brother in the area and believed the status of the Routes to be public footpaths and byways open to all traffic.
 - (ii) She further reports that she visited with family during the school holidays not going every break but, listing February half-term; Easter; May half-term; summer break; October half-term and Christmas.
 - (iii) She continues to describe the Routes as clearly defined tracks that have always run over the same alignment and that she has wandered freely enjoying ease of access having never known any gates, locked gates or stiles across them.
 - (iv) She does not recall directional fingerposts, any other notices or signs on or near the way.
 - (v) She reports: "when walking the dogs we often met other dog walkers using the same access" and "a post office van regularly and a land-rover sometimes".

Comments

- (vi) Mrs S Bittle states that she has walked the Routes believing their status to be both footpaths and byways open to all traffic.
- (vii) Her reporting of the motor vehicle use, although interesting, can now (due to the NERC Act 2006) no longer be evidence to establish public vehicular rights.
- (viii) Therefore, as her evidence is based on walking and her observation of other walkers this submission supports public footpath rights.



PUBLIC RIGHTS OF WAY EVIDENCE FORM

The following questions should be answered as fully as possible and the form returned to Countryside Access, Public Rights of Way, Definitive Map Officer, Monmouthshire County Council, County Hall, Usk, together with a plan showing the alleged public path clearly marked.

IMPORTANT

If your use of the way is especially relevant to the claim an Officer from Monmouthshire County Council will contact you in order to take a more detailed statement from you.

WARNING

WARTING
Please take the time to answer the questions carefully and in full. If it becomes apparent that a witness has kept back any information, the value of that witness's evidence may be questioned. This may cause the witness's case to fail. Incomplete evidence can result in the holding of unnecessary public inquiries and the waste of your public money.
SECTION A: GENERAL
1. Full Name:
Address:
Tel No:
Date of Birth:
Date of Birth.
SECTION B: DETAILS OF THE ROUTE
2 DESCRIBE ROUTE OF WAY:
From _The route of way runs from the woods at Whitelye past High View House through the disputed land
To Barbados down to Botany Bay and then Tintern
I believe status of route is (* please delete where appropriate)*Foetpath/ *Bridleway/ *-(Byway open to all traffic)/ *Restricted Byway. As shown on the attached plan marked in red between the Points
PLEASE BE AS PRECISE AS POSSIBLE
PLEASE DE AS PRECISE AS POSSIBLE
 Have you used the above way? YES If you have used only part of the way, would you mark the part which you used on the plan. (a) For what purpose? (e.g. pleasure, to school/work)
When I visit Catbrook, we would enter the 'public footpath' leading into the forestry. I was shocked when I went a couple of years ago

01-13 SB 10f6



to find that this had been blocked off.

informing me that a person who's land is adjacent to the public footpath had done this, which I found completely unacceptable. I thought the land belonged to the state or forestry commissions and if it is a public right of way, how can someone do this

(b) Where you were going (to and from)? - see above

Walking dogs through the forests from Whitelye to Botany Bay and Tintern

- (c) During which years did you use the way? I am not quite sure but from approximately the mid 1980's onwards.
 - (d) How many times a year? Please be as precise as you can. Was it seasonal? (If different use at different periods, please give approximate dates of various use.)

As I work in a school, we often visited during school holidays. The children loved to visit, as do my grandchildren now. It probably would amount to anything from one to four times during the year.

The dates could be: February half-term; Easter (usually 1 week); May half-term; Summer 6 week break (usually 1 to 2 weeks); October half-term and Christmas time. We didn't usually go every break, but these are the dates within which we would visit.

- (e) By what means (i.e. foot, horse, pedal cycle, cart, motor cycle, motor vehicle) on food
- (f) Is the way, or was it, a short cut for you? If so why? It was the nearest public entry into the forest area from my brothers house.
- (a) When using the path where did you live? If different places for different periods
 please give dates in years
- 4. (b) If you rode a horse
 - (i) where did you stable/keep it and ride it from? Please give dates in years.
 - (ii) At what time of the day was it your custom to ride? Please be as precise as possible.

01-13 SB 20f6



	sir ŊŦiwy
5.	If you were riding, did you ever use the way with the hunt?
6. public	(a) When using it, did you believe you had a right to do so? Yes I believed it was a clootpath
	(b) What made you think you had a right? From when I first went to the area to visit other, they had always walked their dogs into the forestry that way and introduced me way into the forestry.
7.	Have you ever been given permission (whether or not you actually asked for it) to use the way? If so by whom and to do what?
No	
8.	When you used it, was there always a clearly defined track or path which could be followed by a stranger?
Yes	
9.	Has the way always run over the same route? YES If it has altered, give details and dates. Please mark any changes, which you experienced on the plan.
Yes	
10.	Did you keep to the path claimed or wander freely between start and finish? Wandered freely.
Wand	ered freely
11.	To your knowledge have there ever been any gates or stiles on the way? If so where were they and when did you see them? Please mark them on the plan
No to	my knowledge, it's always been easy access\$.
12.	If gates, were any ever locked? If so, say where and when, and by whom? Please mark them on the plan. Not aware of any gates that I recall
13.	Do you remember any direction or finger posts on or near the way? If so, where and

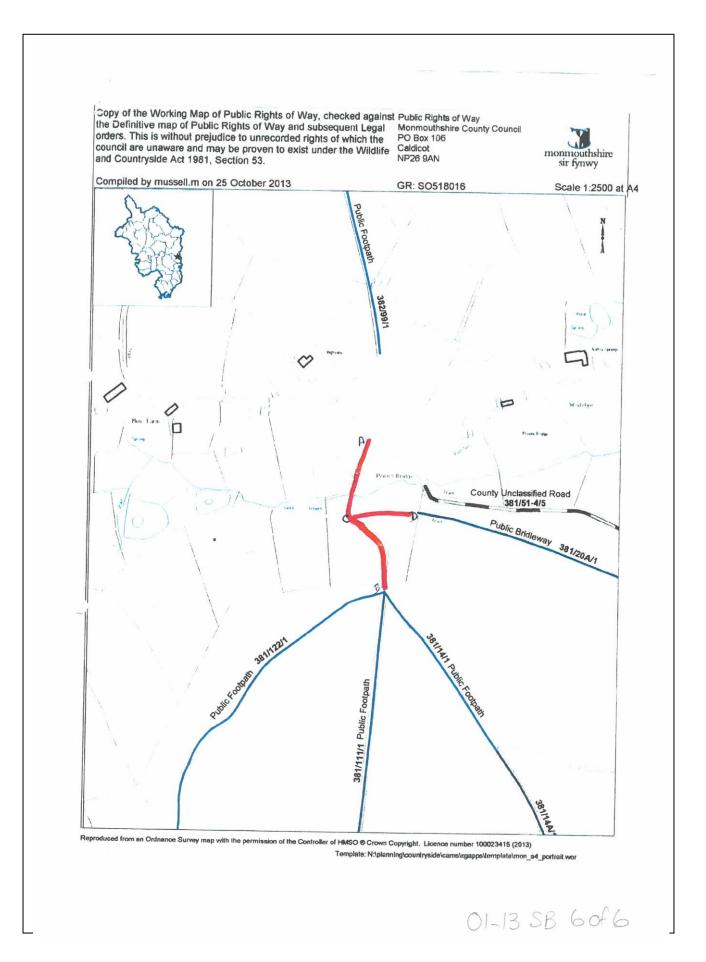
01-13 SB 30f6



-	SI Jany.
	when and what did they say? Please mark them on the plan.
No.	
14.	Do you remember any other notices or signs on or near the way? If so what did they say? Where and when did you see them? Please mark the plan to show location of any signs.
Ca	n't recall.
15	If you have ever been an owner or tenant of land crossed by the way or a worker for him or her, please give names and dates. If not, write "NO".
No	
16	If you were a tenant or employee, did you receive any instructions as to the use of the way by the public? If so, what were they?
N/A	
17.	If you were an owner or tenant, did you recognise that the way was a public right of way?
N/A	
18. N/a	Was a close relative of yours (e.g. spouse or parent) working for a tenant or landowner fronting the way?
19.	Did you ever encounter any obstructions not already described (in 12 above)?
	Yes, a couple of year's ago the access was blocked off!
20.	Have you ever been stopped or turned back or do you know if this has happened to anyone else?
If so, p	lease say, how, where and when this was, and by whom.
No – u	ntil the access was blocked off.
21.	Have you seen other people using the way in the same manner as yourself? Where they your companions? If so, how many were there and when was it? Please give what details you can. hen walking the dogs we often met other dog walkers using the same access.
163, W	men waiking the dogs we often met other dog waikers using the same access.
22.	If you were riding or walking have you ever seen anyone driving motor or horse drawn vehicles? If so, what did you see and how often? Yes Post Office van regularly & a landrover sometimes.
Λ1	ost office varifeguariy & a fandrover sometimes.



23. If you ever did so, when did you last drive, or were a passenger in, a vehicle that went through the way? What type of vehicle was it?
No
24. Did you recognise any people using the way as being owners or tenants of land next to the way? If so, who? No.
25. If you have ceased using the way, please say why.
It was blocked off.
26. If you wish to give any further particulars, please do so here, or continue on a separate sheet.
This track should be opened asap.
 Did someone write down your answers on this form for you? If so, please give his/her name and address No
28. IMPORTANT! Strike out words to answer this.
<u>I am/ am not</u> willing to attend a hearing or public inquiry to stand by what I have written and to answer questions there if this should be necessary
SECTION C: IMPORTANT DECLARATION
Please note: As this form is supporting evidence to a modification application it will become a public document when submitted to the Council and will be open to the public, including the owners of the way.
I hereby certify that to the best of my knowledge and belief the facts that I have stated are true.
Signed: Date: 10(11 2017



01_13MOD_PB: User Evidence Form - SB (37) (pg 6 of 6) Appendix 6.30.6

Summary & comments Mr P Booker

- 1.2. Mr P Booker [38], reports walking for pleasure with his dogs along all the Routes since 1987. Although there is no specific end date recorded on the evidence form, it does represent 26 years from 1987 to 2013, of which 10 years are relevant for the 1977 to 1997 period. An interview was conducted and she has marked on the map all the Routes walked (Appendix 6.3.9).
 - (i) During this period he has regularly visited the area driving up Whitelye Lane, parking at the entrance to the woods and using these byways for "a beautiful walk with my dogs" adding that he "walked here at least once a week in all weathers as it was always beautiful whatever the season".
 - (ii) He reports that he believed he has always had a right to use the Routes as: the paths/tracks were well-worn with regular use; there were way-marker posts and that other people who had lived here all their lives confirmed it was a permitted route.
 - (iii) He continues to describe the Routes as very obvious, regularly used tracks that he kept to and that to his knowledge have never had gates, lock gates or stiles across them.
 - (iv) He does recall directional fingerposts. However, he does not remember any other notices or signs on or near the way. He does not report meeting other people but has said that other people who had lived there all their lives confirmed that using the Routes was permitted.

Comments

- (v) Mr P Booker states that he has walked the Routes believing their status to be both footpaths and bridleways.
- (vi) Therefore, as his evidence is based on walking and his observation of fingerposts, this submission supports public footpath rights.



PUBLIC RIGHTS OF WAY EVIDENCE FORM

The following questions should be answered as fully as possible and the form returned to Countryside Access, Public Rights of Way, Definitive Map Officer, Monmouthshire County Council, County Hall, Usk, together with a plan showing the alleged public path clearly marked.

IMPORTANT

If your use of the way is especially relevant to the claim an Officer from Monmouthshire County Council will contact you in order to take a more detailed statement from you.

WARNING

Please take the time to answer the questions carefully and in full. If it becomes apparent that a witness has kept back any information, the value of that witness's evidence may be questioned. This may cause the witness's case to fail. Incomplete evidence can result in the holding of unnecessary public inquiries and the waste of your public money.

SECTION A: GENERAL
1. Full Name:
Address:
Tel No:
Date of Birth:
· s
SECTION B: DETAILS OF THE ROUTE
2 DESCRIBE ROUTE OF WAY:
From
То
I believe status of route is (* please delete where appropriate)*Footpath/ *Bridleway/ *Byway open to all traffic/ *Restricted Byway
As shown on the attached plan marked in red between the Points
PLEASE BE AS PRECISE AS POSSIBLE
3. Have you used the above way? If you have used only part of the way, would you mark the part which you used on the plan. (a) For what purpose? (e.g. pleasure, to school/work) For Sheer pleasure.

01-13 PEAB 10f6



	COUNTY, COUNTY
	(b) Where you were going (to and from)?
	(c) During which years did you use the way? walk hith my dross.
	at the entrance by ways for a securiful
	C) During which years did you use the way? Walk is it he may digs. I were to nearly 30000
	one and did this walk regularly. I still
	(d) How many times a year? Please be as precise as you can. Was it seasonal?
	(If different use at different periods, please give approximate dates of various use.)
	I walked here at least once a week, in
	all meathers; it was always beautiful, 2 The 1987 whatever the season.
	(e) By what means (i.e. foot, horse, pedal cycle, cart, motor cycle, motor vehicle)
	On foot,
	(f) Is the way, or was it, a short cut for you? If so why?
	No certainly not a short cut forme, but many would have used it as such.
4.	(a) When using the path where did you live? If different places for different periods please give dates – in years.
4.	(b) If you rode a horse
٠.	(i) where did you stable/keep it and ride it from? Please give dates in years.
	NA
	(ii) At what time of the day was it your custom to ride? Please be as precise as
	possible.
	A
5.	If you were riding, did you ever use the way with the hunt?
	X/~
	124
6.	(a) When using it, did you believe you had a right to do so?
	Mer, of course.
	(b) What made you think you had a right?
	The paths I wanks were well-work with regular use and there were
	may-manks. *
7.	Have you ever been given permission (whether or not you actually asked for it) to use the way? If so by whom and to do what?
	No localperple, people who had I'ved here
	No localpeople, people who had lived here all'their lives, confirmed it was a permit
	ronte.

01-13 PEAB 20f6



8.	When you used it, was there always a clearly defined track or path which could be followed by a stranger?
	Yes, Indeed, a very obvions, rigularly used track.
9.	Has the way always run over the same route? YES / NO If it has altered, give details and dates. Please mark any changes, which you experienced on the plan.
10.	Did you keep to the path claimed or wander freely between start and finish? The manual on the path.
11.	To your knowledge have there ever been any gates or stiles on the way? If so where were they and when did you see them? Please mark them on the plan
	No, no thing of this kind, no obstacles.
12.	If gates, were any ever locked? If so, say where and when, and by whom? Please mark them on the plan.
40	
13.	Do you remember any direction or finger posts on or near the way? If so, where and when and what did they say? Please mark them on the plan.
14.	Do you remember any other notices or signs on or near the way? If so what did they
14.	say? Where and when did you see them? Please mark the plan to show location of any signs.
15	If you have ever been an owner or tenant of land crossed by the way or a worker for him or her, please give names and dates. If not, write "NO".
16	If you were a tenant or employee, did you receive any instructions as to the use of the way by the public? If so, what were they?
17.	If you were an owner or tenant, did you recognise that the way was a public right of way?

OLIB PEAR 30f6



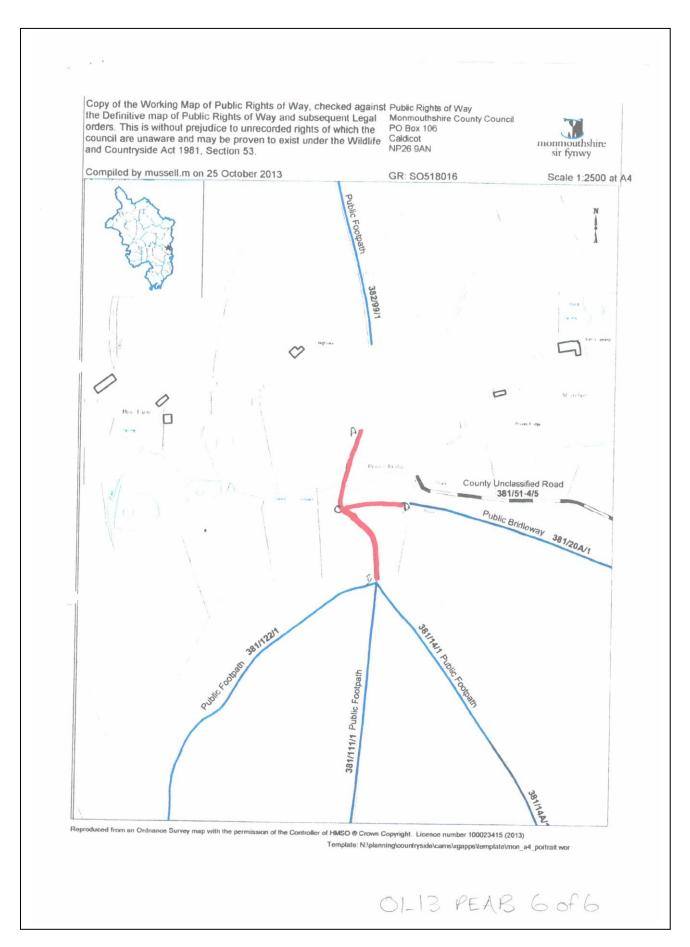
	monmouthshire
18.	Was a close relative of yours (e.g. spouse or parent) working for a tenant or landowner fronting the way?
	NO
19.	Did you ever encounter any obstructions not already described (in 12 above)?
	N0
20.	Have you ever been stopped or turned back or do you know if this has happened to anyone else?
If so,	please say, how, where and when this was, and by whom.
	MA
21.	Have you seen other people using the way in the same manner as yourself? Where they your companions? If so, how many were there and when was it? Please give what details you can.
	$\mathcal{N} \mathcal{O}$
22.	If you were riding or walking have you ever seen anyone driving motor or horse drawn vehicles? If so, what did you see and how often?
	\sim \circ
23.	If you ever did so, when did you last drive, or were a passenger in, a vehicle that went through the way? What type of vehicle was it?
	N/A
24.	Did you recognise any people using the way as being owners or tenants of land next to the way? If so, who?
	/V 0
25.	If you have ceased using the way, please say why.

01-13 PEAB 4 of 6



monmouthshire
26. If you wish to give any further particulars, please do so here, or continue on a separate sheet.
27. Did someone write down your answers on this form for you? If so, please give his/her name and address.
28. IMPORTANT! Strike out words to answer this.
I am/ am not willing to attend a hearing or public inquiry to stand by what I have written and to answer questions there if this should be necessary
SECTION C: IMPORTANT DECLARATION
Please note: As this form is supporting evidence to a modification application it will become a public document when submitted to the Council and will be open to the public, including the owners of the way.
I hereby certify that to the best of my knowledge and belief the facts that I have stated are true.
Signed: Date:

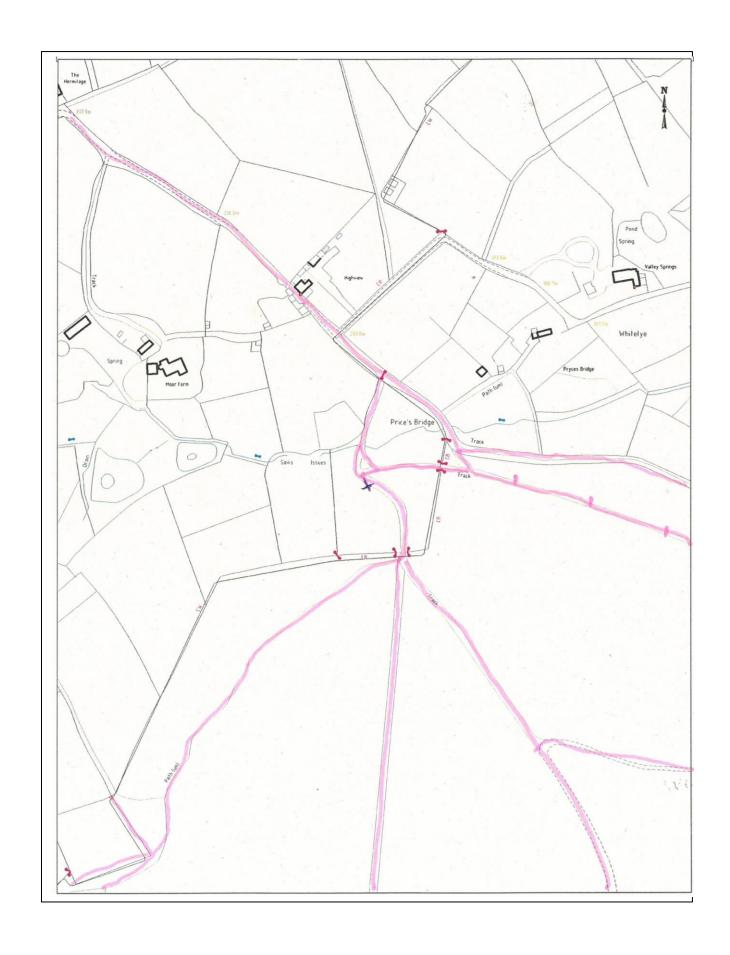
01-13 PEAB 50F6



01_13MOD_PB: User Evidence Form - PEAB (38) (pg 6 of 6) Appendix 6.31.6

NTERVIEW QUESTI ent letter 25/10/2018	ONS CONDUCTED ON THE 15 January 2019 2013: No reply to date 5/11/2018.
lease mark the route see above date).	e/s you have walked on the unmarked map placed before you today.
ou report seeing ma	ny way marks with this symbol *. What does this mean?
the * means that you lease do so?	u are able to mark the map placed before you today with the location of the way-marks
lease sign and date	the map after you have marked it.
an you describe the	se way-marks?
ou reply to question	13 states that you recall finger posts. Please mark the location of these on the map.
Gan n	of remember any Angerposts in mid to late 1980
However	I think there was a finger post at X on the
map in	approximately this position on reflection.
you recall seeing an	y finger posts please describe them?
	the best of my knowledge and belief the replies to the above questions that are recorded
ere are true.	

Q21. I have encountered people walking, some	himes
they were friends a family.	
The Old hady from Trellech Grange said it of	was
Ok to use the paths in question and that the	
were public when I first moved into the one	ea.
Doreen Heath JP	
	orded



01_13MOD_PB: INTERVIEW QUESTION SHEETS: 2019 - PEAB (38) Appendix 6.31.9

Summary & comments Mr D Mayo

- 1.1. Mr D Mayo [39], reports walking for pleasure and work from Babadoes Hill to Whitelye for a period from 1979 to the present. Although there is no specific end date recorded on the evidence form, it does represent 34 years from 1979 to 2013, of which 18 years are relevant for the 1977 to 1997 period.
 - (i) During this period he has lived in the area and believed that he has always had a right to use the Routes either on foot, motorcycle or in the 1990s when he used the post van. He reports using the Routes more than 50 times a year and on occasions as a short cut when foresters were working in the woods.
 - (ii) He continues to describe the Routes as clearly defined tracks that were maintained by the Forestry Commission and have always run over the same alignment which he has kept. Additionally, to his knowledge the Routes have never had gates, locked gates or stiles across them.
 - (iii) He recalls directional fingerpost signs indicating the way to Tintern but does not remember any other signs or notices on or near the Routes.
 - (iv) He reports seeing other people on many occasions using the Routes.
 - (v) At point 26 there is a comment that has been written in pencil and has not appeared clearly in the scanned copy. This comment reads, "Reason for stones. Understand Mr Talbot put them not on his land - concealment Sunday School."

Comments

- (i) Mr D Mayo states that he has walked the Routes but does not specify whether or not he believes their status are either footpaths, bridleways, byways open to all traffic or restricted byways.
- (ii) His reporting of motor vehicle use, although interesting, can now (due to the NERC Act 2006) no longer be evidence to establish public vehicular rights. Furthermore, his use of the post van is by invitation only and is not evidence in support of public vehicular rights.
- (iii) Therefore, as his evidence is based on walking, his observation of footpath signs and other walkers this submission supports public footpath rights.



PUBLIC RIGHTS OF WAY EVIDENCE FORM

The following questions should be answered as fully as possible and the form returned to Countryside Access, Public Rights of Way, Definitive Map Officer, Monmouthshire County Council, County Hall, Usk, together with a plan showing the alleged public path clearly marked.

IMPORTANT

If your use of the way is especially relevant to the claim an Officer from Monmouthshire County Council will contact you in order to take a more

detailed statement from you.
WARNING
Please take the time to answer the questions carefully and in full. If it becomes apparent that a witness has kept back any information, the value of that witness's evidence may be questioned. This may cause the witness's case to fail. Incomplete evidence can result in the holding of unnecessary public inquiries and the waste of your public money.
SECTION A: GENERAL
Full Name: Address:
Tel No:
Date of Birth:
SECTION B: DETAILS OF THE ROUTE
2 DESCRIBE ROUTE OF WAY: From Babadoes hill
To Whitehye
I believe status of route is (* please delete where appropriate)*Footpath/ *Bridleway/ *Byway open to all traffic/ *Restricted Byway As shown on the attached plan marked in red between the Points
PLEASE BE AS PRECISE AS POSSIBLE
Have you used the above way? If you have used only part of the way, would you mark the part which you used on the plan. (a) For what purpose? (e.g. pleasure, to school/work)

01-13DM 10f6



sir fynwy
(b) Where you were going (to and from)? Babadoes to Whitely.
(c) During which years did you use the way? (979 to today.
(d) How many times a year? Please be as precise as you can. Was it seasonal? (If different use at different periods, please give approximate dates of various use.)
(e) By what means (i.e. foot, horse, pedal cycle, cart, motor cycle, motor vehicle) foot - Motorcycle and Post Van. (f) Is the way, or was it, a short cut for you? If so why? yes in the Post Jan, on occasion when foresters where working in Woods.
When foresters where working in woods.
please give dates – in years. 1981 — 1997
1997 - 2017
4. (b) If you rode a horse N ()(i) where did you stable/keep it and ride it from? Please give dates in years.
(ii) At what time of the day was it your custom to ride? Please be as precise as possible.
5. If you were riding, did you ever use the way with the hunt?
6. (a) When using it, did you believe you had a right to do so? This track is known county as the
(b) What made you think you had a right? London ld. it is part of an Ancient track from Chelston to Monmoult.
7. Have you ever been given permission (whether or not you actually asked for it) to use the way? If so by whom and to do what? \(\sum_{\omega} \tag{\lambda}

01-13 DJM 20f6



8.	When you used it, was there always a clearly defined track or path which could be followed by a stranger? yes, AS II- was maintained by the forcesting	
9.	Has the way always run over the same route? If it has altered, give details and dates. Please mark any changes, which you experienced on the plan.	
10.	Did you keep to the path claimed or wander freely between start and finish?	
11.	To your knowledge have there ever been any gates or stiles on the way? If so where were they and when did you see them? Please mark them on the plan No. Only When MR Talbot woved in and blocked if off with Large Stare	Sec 26
12.	If gates, were any ever locked? If so, say where and when, and by whom? Please mark them on the plan. No gates	
13.	Do you remember any direction or finger posts on or near the way? If so, where and when and what did they say? Please mark them on the plan. yes — Time term	
14.	Do you remember any other notices or signs on or near the way? If so what did they say? Where and when did you see them? Please mark the plan to show location of any signs.	
15	If you have ever been an owner or tenant of land crossed by the way or a worker for him or her, please give names and dates. If not, write "NO". $\mathcal{N}_{\mathcal{D}}$	
16	If you were a tenant or employee, did you receive any instructions as to the use of the way by the public? If so, what were they?	
17.	If you were an owner or tenant, did you recognise that the way was a public right of way?	

01-13 DJM 30f6



monmouthshire cousty, council. sir fynwy
18. Was a close relative of yours (e.g. spouse or parent) working for a tenant or landowner fronting the way?
19. Did you ever encounter any obstructions not already described (in 12 above)? yes, Very Large Stones, Placed by Talkot With a J.C.B.
20. Have you ever been stopped or turned back or do you know if this has happened to anyone else?
If so, please say, how, where and when this was, and by whom.
Have you seen other people using the way in the same manner as yourself? Where they your companions? If so, how many were there and when was it? Please give what details you can.
22. If you were riding or walking have you ever seen anyone driving motor or horse drawn vehicles? If so, what did you see and how often? Yes, bots before he blocked it off
23. If you ever did so, when did you last drive, or were a passenger in, a vehicle that went through the way? What type of vehicle was it? Post Vam 1990's.
24. Did you recognise any people using the way as being owners or tenants of land next to the way? If so, who? ∧₀
25. If you have ceased using the way, please say why. Because TalBot has blocked it

01-13 DJM 4 of 6



separate sheet.

Roosen de shores.
undertail of tabet put in
Burdon Eurosa.

- 27. Did someone write down your answers on this form for you? If so, please give his/her name and address.
- 28. IMPORTANT! Strike out words to answer this.

<u>I am/ amrnet</u> willing to attend a hearing or public inquiry to stand by what I have written and to answer questions there if this should be necessary

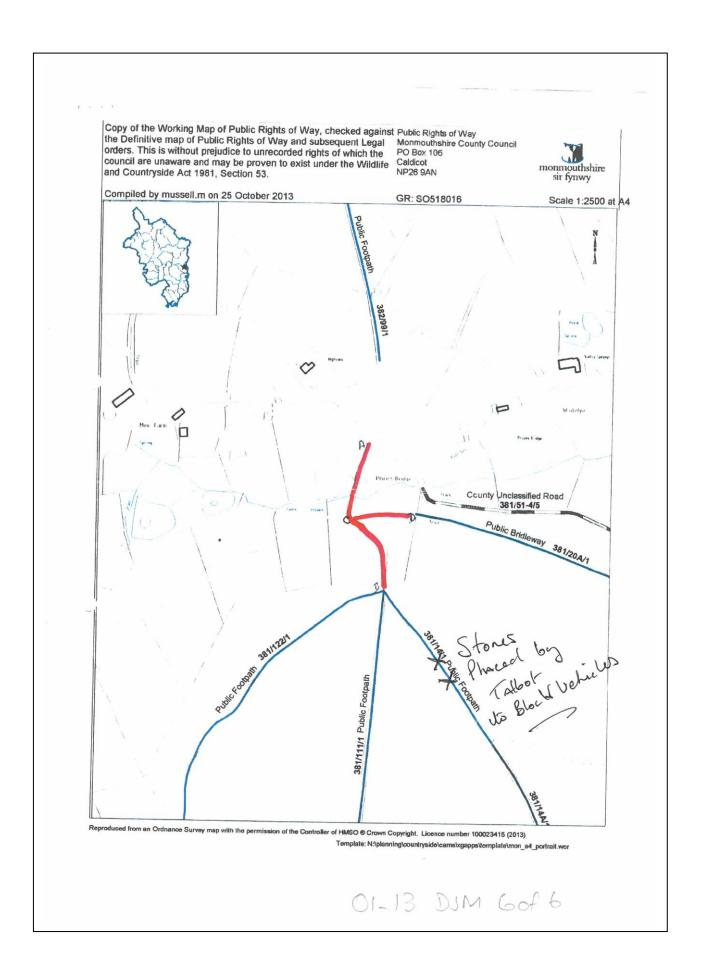
SECTION C: IMPORTANT DECLARATION

Please note: As this form is supporting evidence to a modification application it will become a public document when submitted to the Council and will be open to the public, including the owners of the way.

I hereby certify that to the best of my knowledge and belief the facts that I have stated are true.

Signed: Ut Dong Mayo Date: 29.7.17.

01-13 DJM 5 of 6



01_13MOD_PB: User Evidence Form - DJM (39) (pg 6 of 6) Appendix 6.32.6

Summary & comments Mr D Hoskins

- 1.1. Mr D Hoskins [40&40a], having Mrs R Hoskins write down his answers, reports using the Routes for walking and with a vehicle from Botany Bay and Barbadoes to Whitelye. He recalls using the Routes as a child from about 1942 and since 1950 both walking and with a vehicle. Although there is no specific end date recorded on the evidence form, it does represent 71 years from 1942 to 2013, of which 20 years are relevant for the 1977 to 1997 period.
 - (i) He has lived in the area since 1936. He always believed he had a right to use the Routes. He further reports that he used the Routes several times a year believing them to be public byways open to all traffic.
 - (ii) He continues to describe the Routes as clearly defined tracks that have always run over the same alignment and which he has kept. These Routes have to his knowledge never had gates, locked gates or stiles across them.
 - (iii) He reports seeing other "walkers, cyclists and a motor vehicle over the period of my life many"; "occasionally a 4x4 vehicle and several tractors" and he last used a "VW pick-up in the 1980s-1990s when delivering firewood".
 - (iv) He continues that he knew the Crockett Family, who owned and lived at Moor Farm, sometimes seeing them on the track.
 - (v) He states that he was born and grew up in the area and has used these Routes all his life.

Comments

- (vi) Mr D. Hoskins states that he has walked and driven a motor vehicle over the Routes believing the status of the Routes to be byways open to all traffic.
- (vii) His reporting of motor vehicle use, although interesting, can now (due to the NERC Act 2006) no longer be evidence to establish public vehicular rights. Furthermore, some of his reported use was for the delivery of firewood which represents an invitation and therefore not evidence in support of public vehicular rights.
- (viii) Therefore, as his evidence is based on walking and his observation of other walkers and cyclists, this submission supports public footpath and bridleway rights.



PUBLIC RIGHTS OF WAY EVIDENCE FORM

The following questions should be answered as fully as possible and the form returned to the Corporate Director – Environment, FAO Public Rights of Way Definitive Map Officer, Monmouthshire County Council, County Hall, Cwmbran, NP44 2XH, together with a plan showing the alleged public path clearly marked.

IMPORTANT

If your use of the way is especially relevant to the claim an Officer from Monmouthshire County Council will contact you in order to take a more detailed statement from you.

Please take the time to answer the questions carefully and in full. If it becomes apparent that a witness has kept back any information, the value of that witness's evidence may be questioned. This may cause the witness's case to fail. Incomplete evidence can result in the holding of unnecessary public inquiries and the waste of your public money.

	This may cause the witness's case to fail. Incomplete evidence can result in the nnecessary public inquiries and the waste of your public money.
SECTION	A: GENERAL
4 5.11	

Full Name:

Address:

Tel No:

Date of Birth:

SECTION B: DETAILS OF THE ROUTE

2 DESCRIBE ROUTE OF WAY:

From PRYCES BRIDGE, WHITELYE TO BARBADOES

JO FROM PRYCES BRIDGE TO SAWYERS PLACE

I believe status of route is (* please delete where appropriate)*Footpath/ *Bridleway/ *Byway open to all traffic/ *Restricted Byway

As shown on the attached plan marked in red between the Points

PLEASE BE AS PRECISE AS POSSIBLE

Have you used the above way?

If you have used only part of the way, would you mark the part which you used on the plan.

(a) For what purpose? (e.g. pleasure, to school/work)

AS A SHORT CUT WITH A VEHICLE AND WITH TIMBER EQUIPMENT WHEN WORKING FOR MYSELF, ALWAYS WALKED THROUGH

OL 13 DH 40 10 f 6



(b) Where you were going (to and from)? TO AND FROM BOTANY BAY AND BARBADOES TO DHITELYE
TO AND FROM BOTANY DAY, THE
BACRADOES TO BHITELYE
(c) During which years did you use the way?
(c) During which years did you use the way? AS A CHILD FROM ABOUT 1942 AND
CILL LOSO I HAVE USED IT FOR WALKING
SINCE AND WITH A VEHICLE.
SINCE 1950 I FLAVE USED IT FOR WALKING (d) How many times a year? Please be as precise as you can. Was it seasonal?
(if different use at different periods, please give approximate dates of various use.)
WHEN I NEEDED TO - SEVERAL
TIMES A YEAR
(e) By what means (i.e. foot, horse, pedal cycle, cart, motor cycle, motor vehicle)
ON FOOT AND IN A MOTOR VEHICLE
(f) Is the way, or was it, a short cut for you? If so why?
YES IT WAS A SHORT CUT
(a) When using the path where did you live? If different places for different periods
please give dates – in years.
TINTERN SINCE 1936,
MY MOTHER WAS BORN AND LIVED AT
1 (7) (8)
4. (b) If you rode a horse
(i) where did you stable/keep it and ride it from? Please give dates in years.
NIA
(ii) At what time of the day was it your custom to ride? Please be as precise as
possible.
p-55518-15.
If you were riding, did you ever use the way with the hunt?
NA
6. (a) When using it, did you believe you had a right to do so?
(23
(b) What made you think you had a right?
IT WAS ALWAYS A WELL USED TRACKAN
ALWAYS ACKNOWLEDGED AS SUCH.
7. Have you ever been given permission (whether or not you actually asked for it) to
use the way? If so by whom and to do what?
NO

01-13 DH 40 20f6



	su Jyanvy
8.	When you used it, was there always a clearly defined track or path which could be followed by a stranger?
9.	Has the way always run over the same route? YES LNO- If it has altered, give details and dates. Please mark any changes, which you experienced on the plan.
10.	Did you keep to the path claimed or wander freely between start and finish?
11.	To your knowledge have there ever been any gates or stiles on the way? If so where were they and when did you see them? Please mark them on the plan
12.	If gates, were any ever locked? If so, say where and when, and by whom? Please mark them on the plan.
13.	Do you remember any direction or finger posts on or near the way? If so, where and when and what did they say? Please mark them on the plan. ERE WERE LOSTS BUT I DIDN'T TAKE ANY NOTICE OF WHAT THEY SAID.
14.	Do you remember any other notices or signs on or near the way? If so what did they say? Where and when did you see them? Please mark the plan to show location of any signs.
15	If you have ever been an owner or tenant of land crossed by the way or a worker for him or her, please give names and dates. If not, write "NO".
16	If you were a tenant or employee, did you receive any instructions as to the use of the way by the public? If so, what were they?
17.	If you were an owner or tenant, did you recognise that the way was a public right of way?

01-13 DH 40 30f 6.

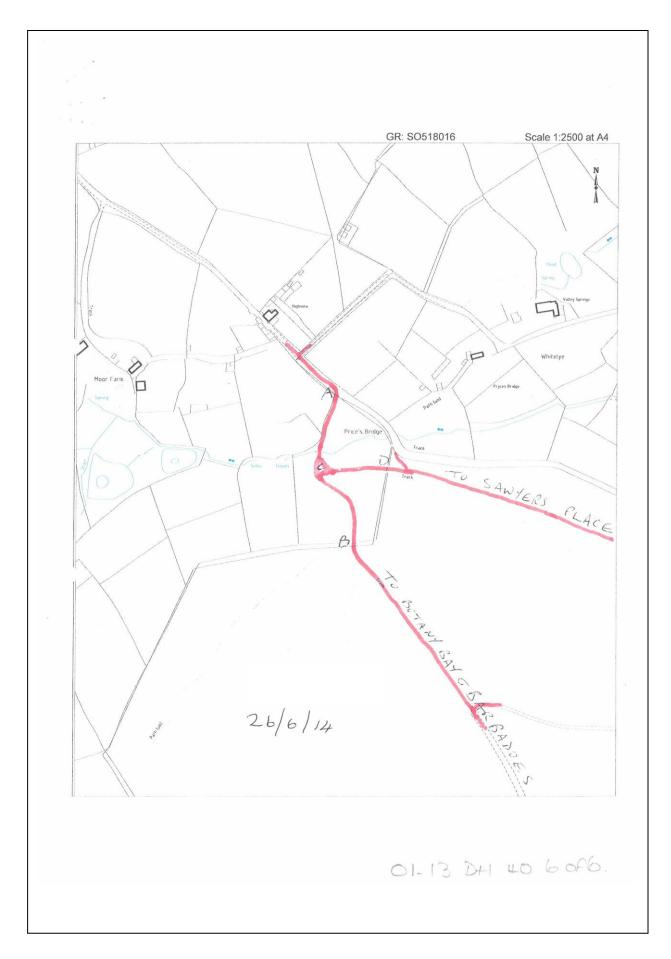


18.	Was a close relative of yours (e.g. spouse or parent) working for a tenant or
10.	landowner fronting the way?
	NO
19.	Did you ever encounter any obstructions not already described (in 12 above)?
	NO
20.	Have you ever been stopped or turned back or do you know if this has happened to anyone else?
If so,	please say, how, where and when this was, and by whom.
21.	Have you seen other people using the way in the same manner as yourself? Where
	they your companions? If so, how many were there and when was it? Please give
	YES, WALKERS, CYCLISTS AND A
	YES, WALKERS, CYCLISTS AND A MOTOR VEHICLE, OVER THE PERI
22.	If you were riding or walking have you ever seen anyone driving motor or horse drawn vehicles? If so, what did you see and how often?
	OCCASIONALLY A HXH VEHICLE
	AND SEVERAL TRACTORS
23.	If you ever did so, when did you last drive, or were a passenger in, a vehicle that wen through the way? What type of vehicle was it?
	A VN PICK-UP IN THE 1980'S - 1990'S
W	HEN DELIVERING FIREWOOD
24.	Did you recognise any people using the way as being owners or tenants of land next to the way? If so, who?
	I KNEW THE WASHETT FAMILY HO LIVED AT MOOR FARM AND SON If you have ceased using the way, please say why.
W	HO LIVED AT MOOR FARM AND SON SAW THEM ON THE TRACK.
25.	If you have ceased using the way, please say why.
M	Y AGE BUT MY FAMILY HAVE
(ONTINUED TO USE THESE ROUTE
	01-13 D+1 40 40



sir fynny	
26. If you wish to give any further particulars, please do so here, or continue on a separate sheet.	
I WAS BORN AND GREW UP IN	
THE AREA AND HAVE USED	
THESE ROUTES ALL MY LIFE	
I WAS BORN AT BAY IN 1936	
AND MOVED TO IN 1956 AND THEN	
BOTANY BAY	
IN 1966 WHERE I AM STILL	
LIVING.	
27. Did someone write down your answers on this form for you? If so, please give	
his/her name and address MRS. HOTANY BAY	
his/her name and address MRS. HOTANY BAY	
28. Strike out words to answer this. Lam/ am not willing to attend a hearing or public inquiry to stand by what I have	
28. Strike out words to answer this. Lam/ am not willing to attend a hearing or public inquiry to stand by what I have written and to answer questions there if this should be necessary	
28. Strike out words to answer this. Lam/ am not willing to attend a hearing or public inquiry to stand by what I have written and to answer questions there if this should be necessary SECTION C: IMPORTANT DECLARATION Please note: As this form is supporting evidence to a modification application it will become a public document when submitted to the Council and will be open to the	

01-13 DH 40 50F6



01_13MOD_PB: User Evidence Form - DH (40) (pg 6 of 6) Appendix 6.33.6



Hosking_40a

PUBLIC RIGHTS OF WAY EVIDENCE FORM

The following questions should be answered as fully as possible and the form returned to Countryside Access, Public Rights of Way, Definitive Map Officer, Monmouthshire County Council, County Hall, Usk, together with a plan showing the alleged public path clearly marked.

IMPORTANT

If your use of the way is especially relevant to the claim an Officer from Monmouthshire County Council will contact you in order to take a more detailed statement from you.

WARNING

Please take the time to answer the questions carefully and in full. If it becomes apparent that a witness has kept back any information, the value of that witness's evidence may be questioned. This may cause the witness's case to fail. Incomplete evidence can result in the holding of unnecessary public inquiries and the waste of your public money.

SECT	MOL	Λ.	CEN	IEDA	1
SECI	IUIN	A.	GEI	ACKA	_

Full Name: Address:
 Tel No:
Date of Birth:

SECTION B: DETAILS OF THE ROUTE

2 DESCRIBE ROUTE OF WAY:

From PRYCES BRIDGE, WHITELYE TO BARBADOES TOOL GROM PRYCES BRIDGE TO SAWYERS PLACE

I believe status of route is (* please delete where appropriate)*Footpath/*Bridleway/*Byway open to all traffic/*Restricted Byway

As shown on the attached plan marked in red between the Points

PLEASE BE AS PRECISE AS POSSIBLE

Have you used the above way? YES / NO
If you have used only part of the way, would you mark the part which you used on the plan.
(a) For what purpose? (e.g. pleasure, to school/work)

AS A SHORTCUT WITH A VEHICLE AND WITH TIMBER EQUIPMENT WHEN WORKING FOR MYSELF AND HAVE ALWAYS WAKKED THROUGH

· 01-13 DH 40a / of 6



monmouthshire county, council sir build
(b) Where you were going (to and from)?
TO AND FROM BOTANY BAY AND BARBADOES
TO WHITELYE
(c) During which years did you use the way?
AS A CHILD FROM ABOUT 1942 AND
SINCE 1950 I HAVE USED IT FOR WALKING AND
SINCE 1950 I HAVE USED IT FOR WALKING AND Wild How many times a year? Please be as precise as you can. Was it seasonal?
(If different use at different periods, please give approximate dates of various use.)
WHENEVER I NEEDED TO - SEVERAL
TIMES A YEAR
(e) By what means (i.e. foot, horse, pedal cycle, cart, motor cycle, motor vehicle)
ON FOOT AND IN A MOTOR VEHICLE
(f) Is the way, or was it, a short cut for you? If so why?
YES IT WAS A SHORT CUT
1ES IT WAS A SHORT CUT
4. (a) When using the path where did you live? If different places for different periods
please give dates – in years.
TINTERN SINCE 1936
MY MOTHER WAS BORN AND LIVED
4. (b) If you rode a horse
(i) where did you stable/keep it and ride it from? Please give dates in years.
NIA
(ii) At what time of the day was it your custom to ride? Please be as precise as
possible.
5. If you were riding, did you ever use the way with the hunt?
NA
6. (a) When using it, did you believe you had a right to do so?
YES
(b) What made you think you had a right?
IT WAS ALWAYS A WELL USED TRACK
AND ALWAYS ACKNOWLEDGED AS SUCH
7. Have you ever been given permission (whether or not you actually asked for it) to use the way? If so by whom and to do what?
NO
100

01_13 DH 40a 20fb



When you used it, was there always a clearly defined track or path which could be
followed by a stranger?
7ES
Has the way always run over the same route? YES / NO If it has altered, give details and dates. Please mark any changes, which you experienced on the plan.
Did you keep to the path claimed or wander freely between start and finish?
To your knowledge have there ever been any gates or stiles on the way? If so where were they and when did you see them? Please mark them on the plan
NONE
If gates, were any ever locked? If so, say where and when, and by whom? Please mark them on the plan.
N/A
Do you remember any direction or finger posts on or near the way? If so, where and when and what did they say? Please mark them on the plan.
TICE OF WHAT THEY SAID Do you remember any other notices or signs on or near the way? If so what did they
say? Where and when did you see them? Please mark the plan to show location of any signs.
NO
If you have ever been an owner or tenant of land crossed by the way or a worker for him or her, please give names and dates. If not, write "NO".
If you were a tenant or employee, did you receive any instructions as to the use of the way by the public? If so, what were they?
If you were an owner or tenant, did you recognise that the way was a public right of way?

01-13 DH 40a 30f6.



monmouthshire county, council sir fynity
18. Was a close relative of yours (e.g. spouse or parent) working for a tenant or landowner fronting the way?
No
19. Did you ever encounter any obstructions not already described (in 12 above)?
NO
20. Have you ever been stopped or turned back or do you know if this has happened to anyone else?
If so, please say, how, where and when this was, and by whom.
21. Have you seen other people using the way in the same manner as yourself? Where they your companions? If so, how many were there and when was it? Please give what details you can.
YES WALKERS, CYCLISTS AND A MOTOR VEHICLE, OVER THE PERIOD OF MY LIFE MANY
22. If you were riding or walking have you ever seen anyone driving motor or horse drawn vehicles? If so, what did you see and how often?
OCCASIONALLY A 4X4 VEHICLE AND SEVERAL TRACTORS
23. If you ever did so, when did you last drive, or were a passenger in, a vehicle that went through the way? What type of vehicle was it?
A VW PICK-UP IN THE 1980'S - 1990'S
WHEN DELIVERING FIREWOOD
24. Did you recognise any people using the way as being owners or tenants of land next to the way? If so, who?
I KNEW THE CROCKETT FAMILY WHO
LIVED AND OWNED MOOR FARM AND SOMETIMES SAW THEM ON THE TRACK 25. If you have ceased using the way, please say why.
MY AGE BUT MY FAMILY HAVE
CONTINUED TO USE THESE ROUTES

01-13 DH 400 4096



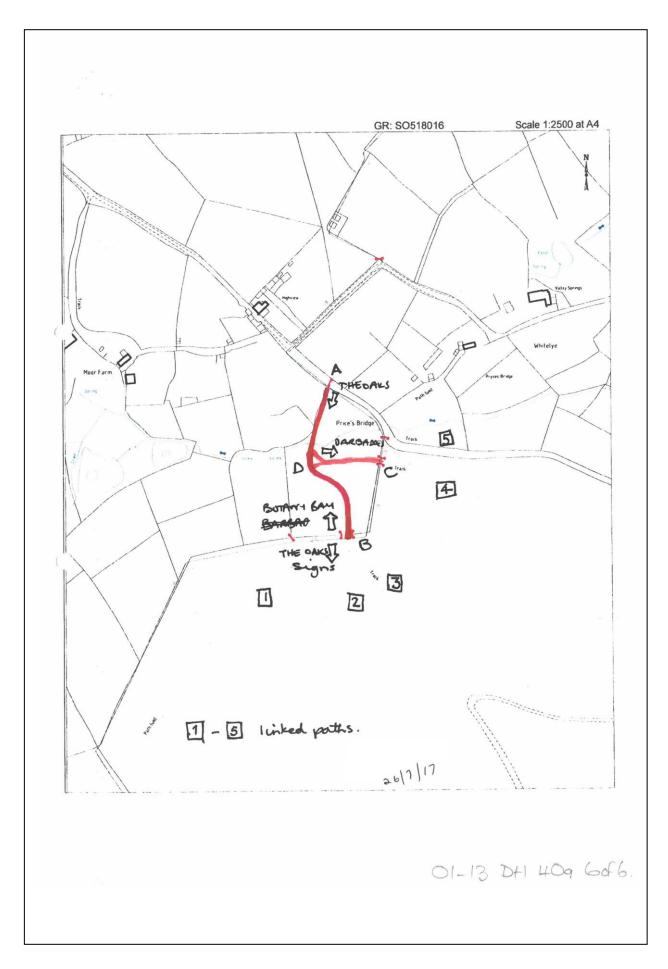
26. If you wish to give any further particulars, please do so here, or continue on a	1
separate sheet.	
I WAS BORN AND GREW UP IN	
THE AREA AND HAVE USED	
THESE ROUTES ALL MY LIFE.	
I WAS BORN AT	
BOTANY BAY IN 1936 AND MOVED	
TO IN 1956	
AND THEN TO	
BOTANY BAY IN 1966 WHERE	
I AM STILL LIVING	
THIS STATEMENT REFERS TO THE	
ROUTES MARKED IN RED ON THE	
MAP ATTACHED - A TO B and CTOD	
27. Did someone write down your answers on this form for you? If so, please give	
bis/her name and address. MRS. BoTANY BAY, TIN	TERN
28. <u>IMPORTANT!</u> Strike out words to answer this.	
l amí am not willing to attend a hearing or public inquiry to stand by what I have	
written and to answer questions there if this should be necessary	
SECTION C: IMPORTANT DECLARATION	
Please note: As this form is supporting evidence to a modification application it will become a public document when submitted to the Council and will be open to the	
public, including the owners of the way.	
I hereby certify that to the best of my knowledge and belief the facts that I have	
I hereby certify that to the best of my knowledge and belief the facts that I have stated are true. Date: 2.6. 7. 1.7.	

01_13MOD_PB: User Evidence form DH (40a) (pg 5 of 6) Appendix 6.33.11

THIS IS A COPY OF EVIDENCE FORM

01-13 DH 40a 50f6

SUGHNED ON 26/6/14



01_13MOD_PB: User Evidence form DH (40a) (pg 6 of 6) Appendix 6.33.12